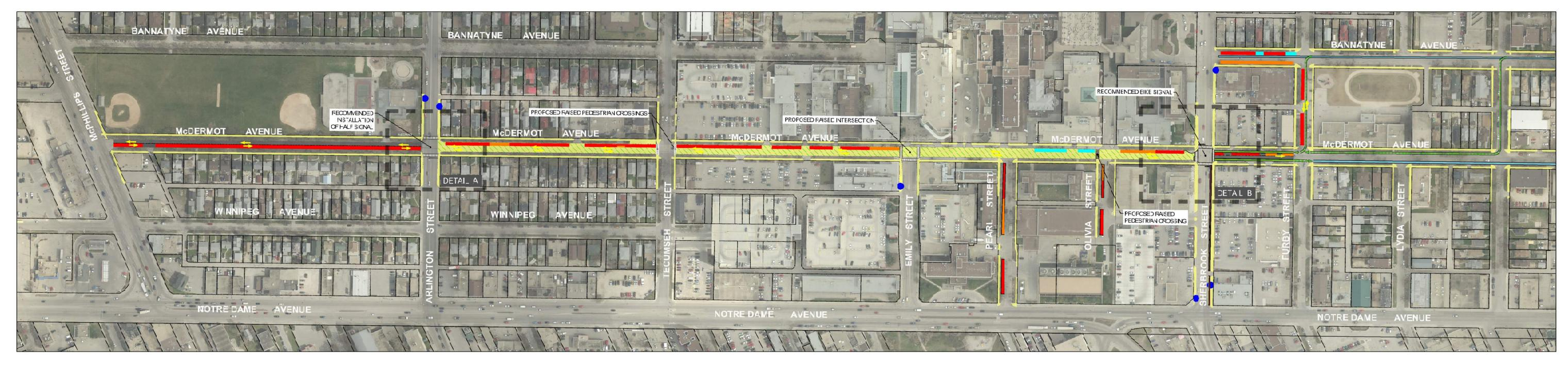
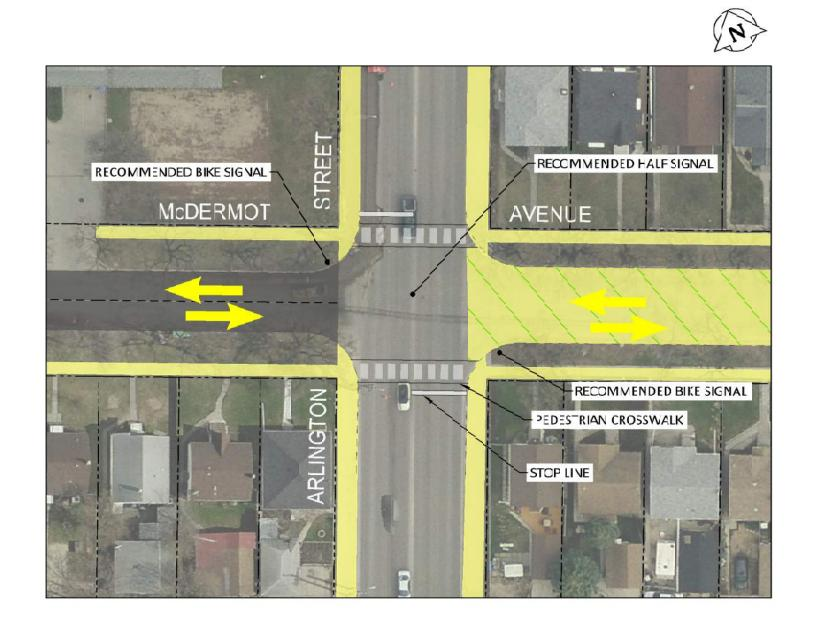
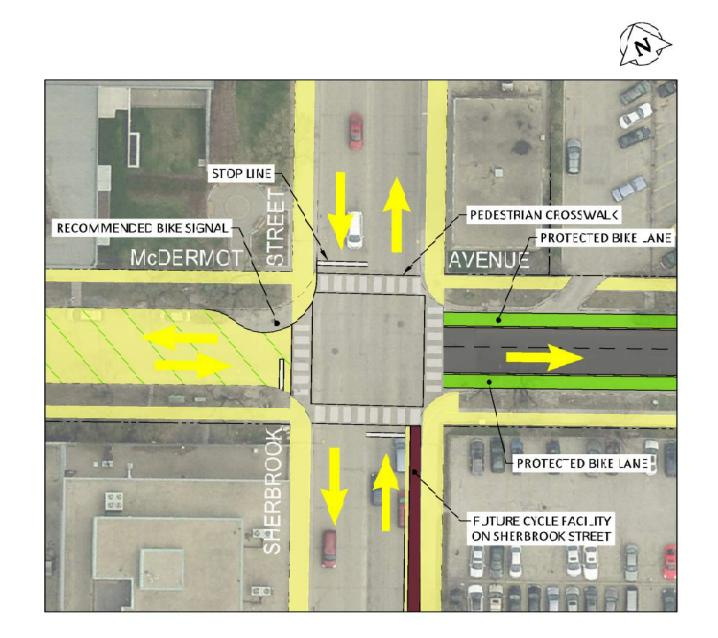
## OPTION 2 NEIGHBOURHOOD GREENWAY



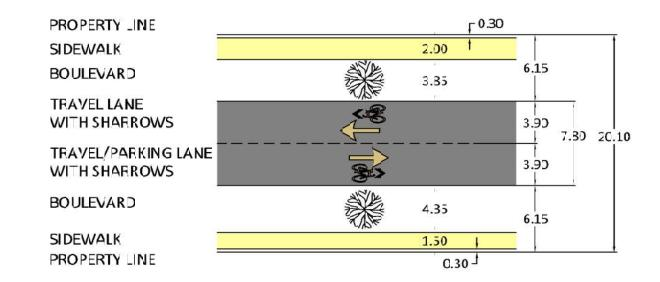




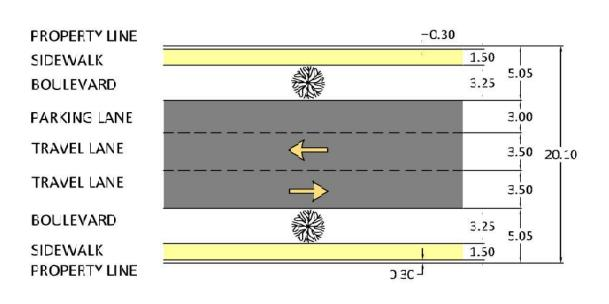
DETAIL A - MCDERMOT AVENUE AT ARLINGTON STREET



DETAIL B - MCDERMOT AVENUE AT SHERBROOK STREET



MCDERMOT AVENUE
MCPHILLIPS STREET TO ARLINGTON STREET



MCDERMOT AVENUE
ARLINGTON STREET TO SHERBROOK STREET

NTS

BIKE LANE
MOUNTABLE CURB
PARKING LANE
TRAVEL LANE
MOUNTABLE CURB
BIKE LANE
BOULEVARD
SIDEWALK
PROPERTY LINE

MCDERMOT AVENUE

MCDERMOT AVENUE

PROPERTY LINE

SIDEWALK

BOULEVARD

SHERBROOK STREET TO FURBY/KATE STREET

## **LEGEND:**

PROPOSED SIDEWALK
PROPOSED BIKE LANE
PROPOSED TRAVEL LANE
PROPOSED PARKING
PROPOSED ACCESSIBLE PARKING
PROPOSED LOADING
PROPOSED ACCESSIBLE LOADING
PROPOSED CONNECTION
FUTURE BIKE FACILITY
EXISTING BIKE FACILITY
PROPOSED NEIGHBOURHOOD GREENWAY
EXISTING BUS STOP

